
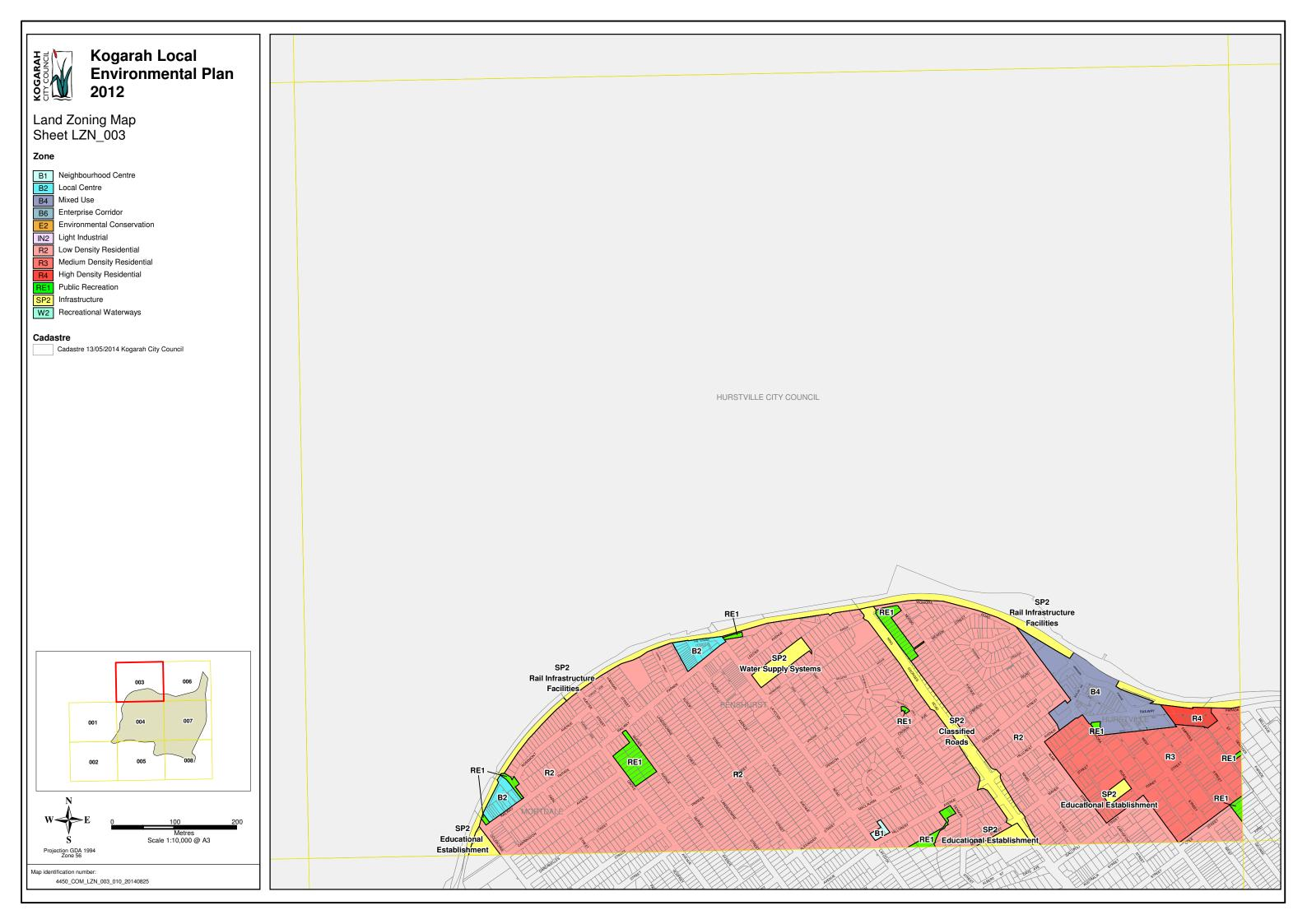
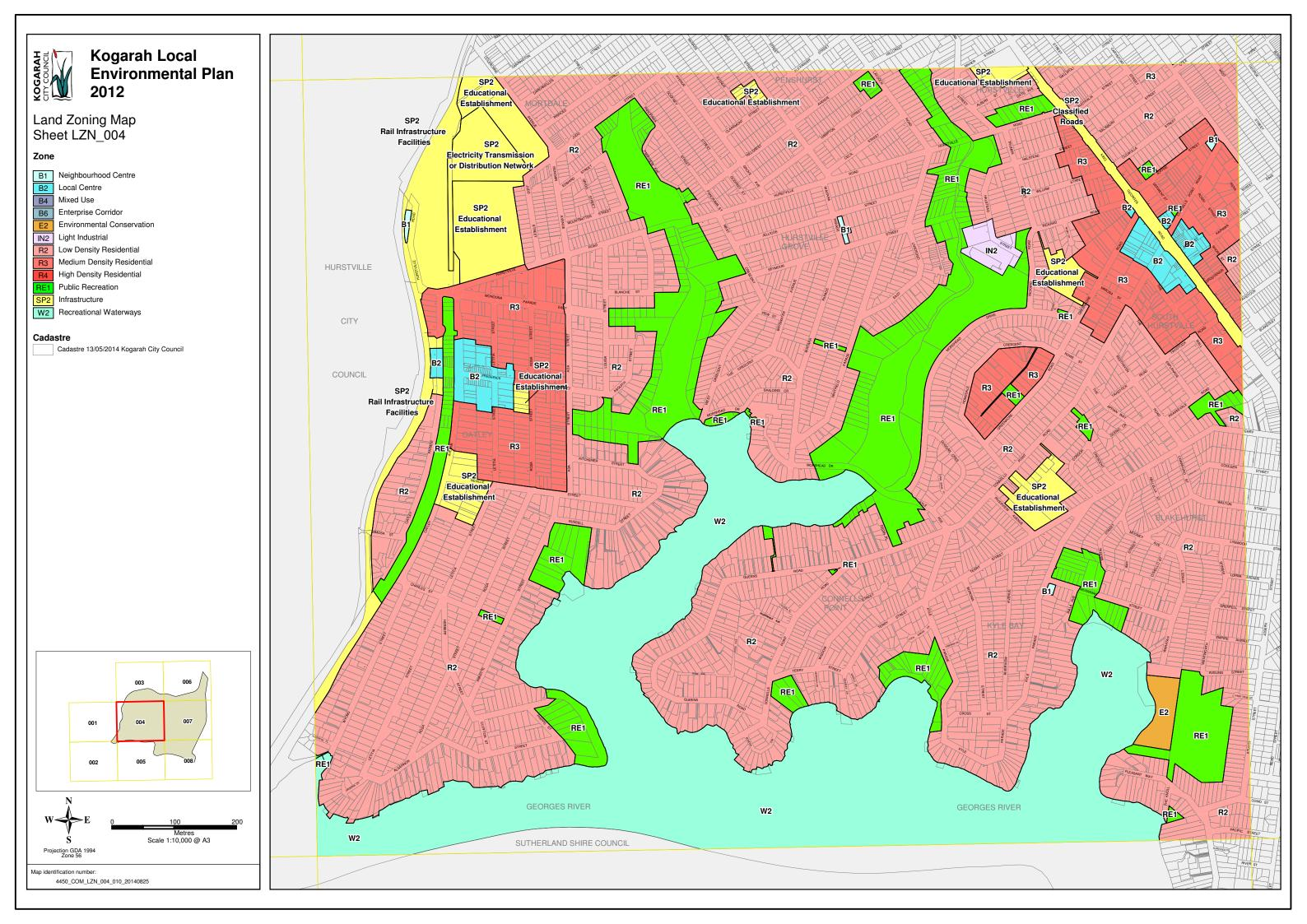
Kogarah Local Environmental Plan 2012	
Land Zoning Map Sheet LZN_001	
Zone	
B1Neighbourhood CentreB2Local CentreB4Mixed UseB6Enterprise CorridorE2Environmental ConservationIN2Light IndustrialR2Low Density ResidentialR3Medium Density ResidentialR4High Density ResidentialR5InfrastructureSP2InfrastructureW2Recreational Waterways	
Cadastre Cadastre 13/05/2014 Kogarah City Council	
003 006 001 004 007 002 005 008	
N S S Projection GDA 1994 Zone 56 N 0 100 200 Metres Scale 1:10,000 @ A3	
Map identification number: 4450_COM_LZN_001_010_20140825	

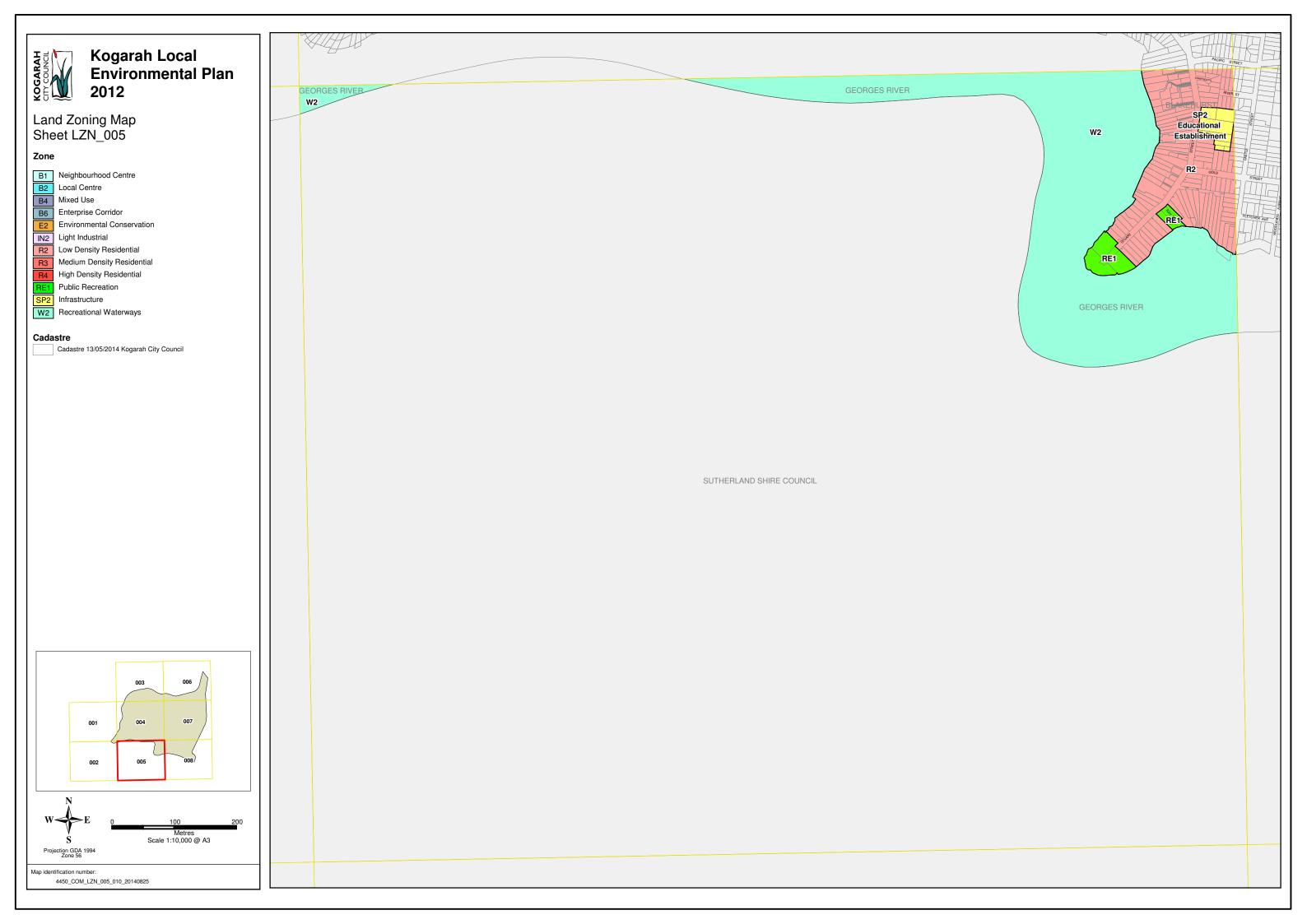


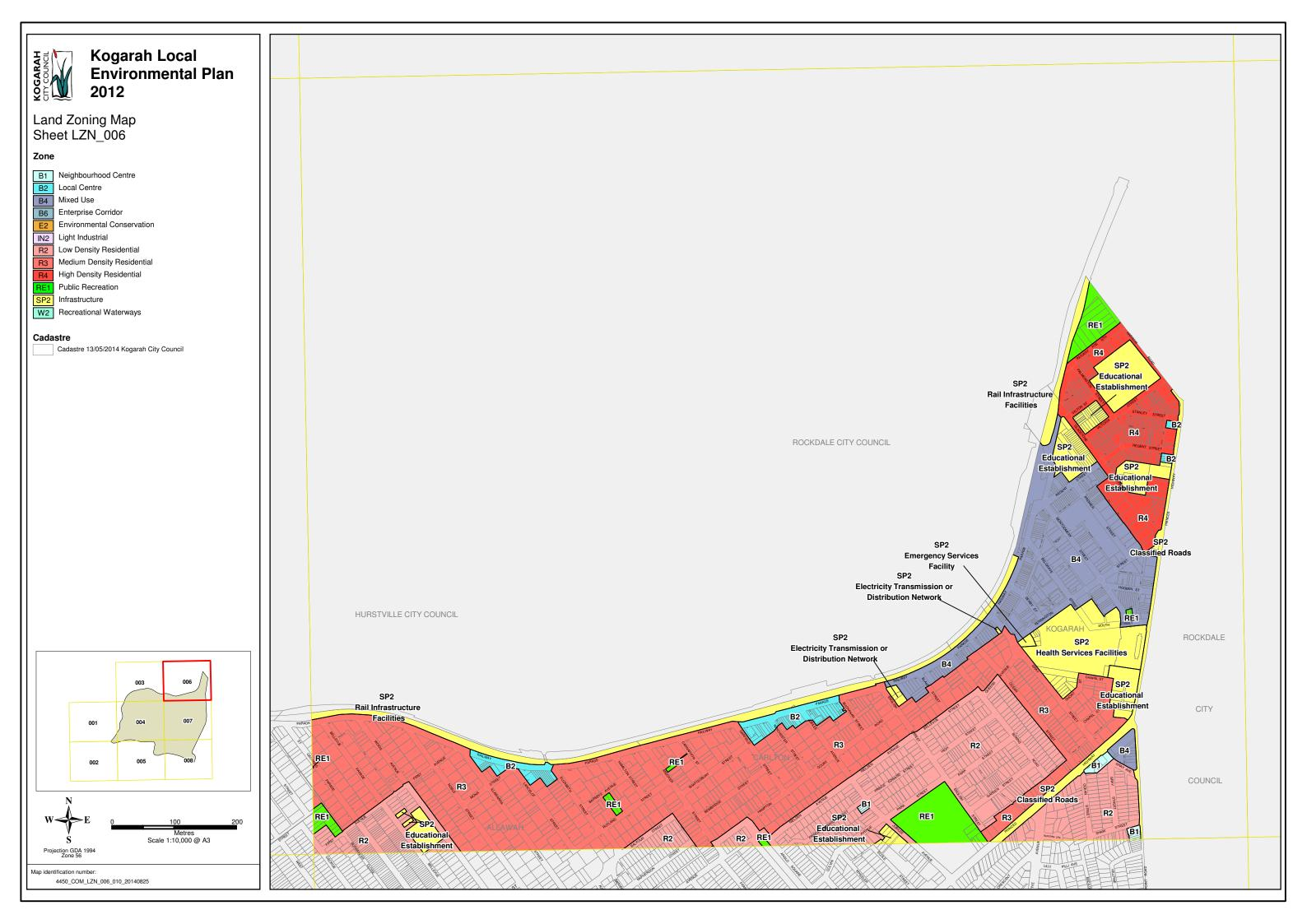


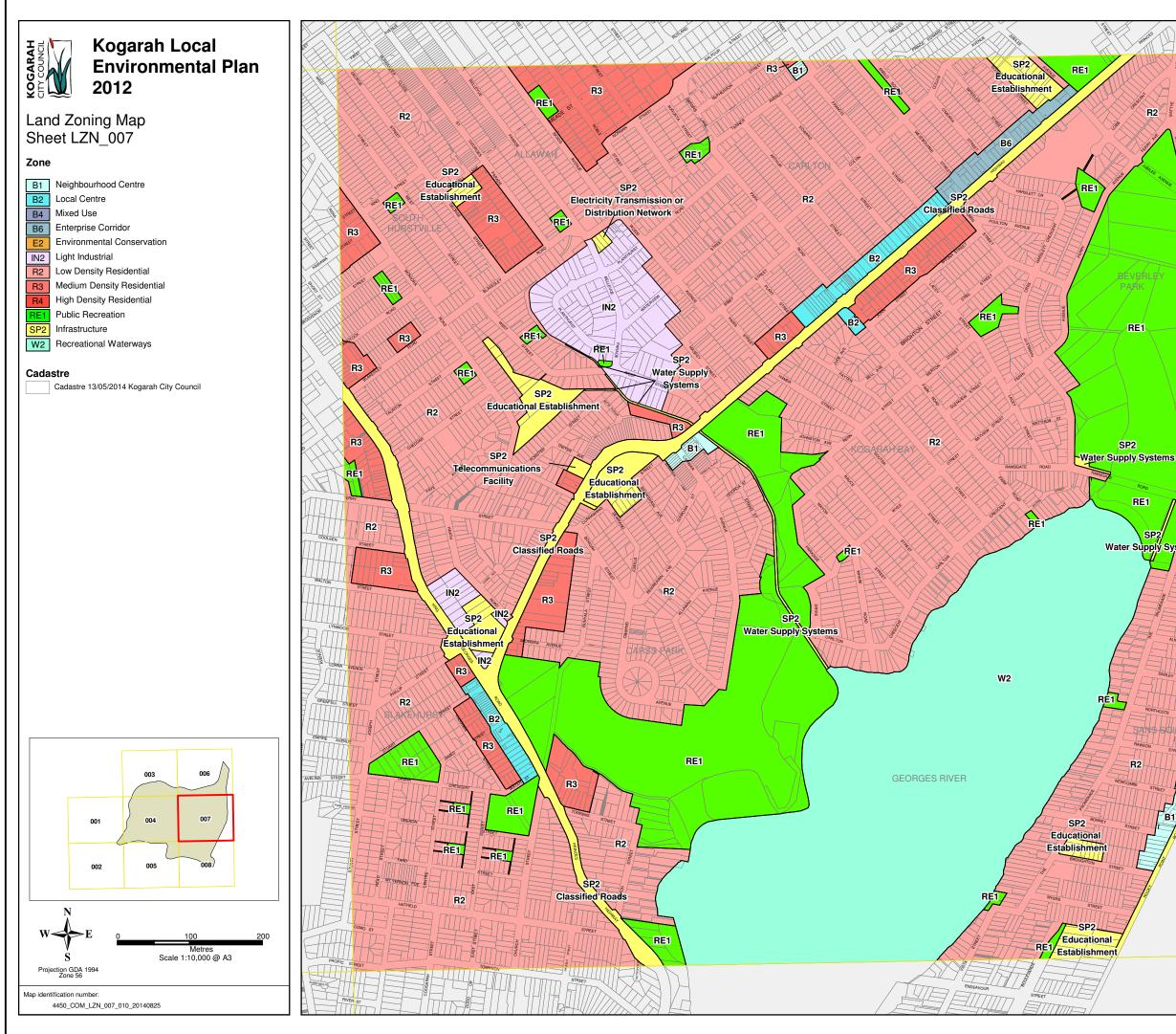
		\rightarrow	
		GEORGES RIVER	
	SP2	W2	
	Rail Infrastructure Facilities		
	r donitioo		
AND SHIRE COUNCIL			

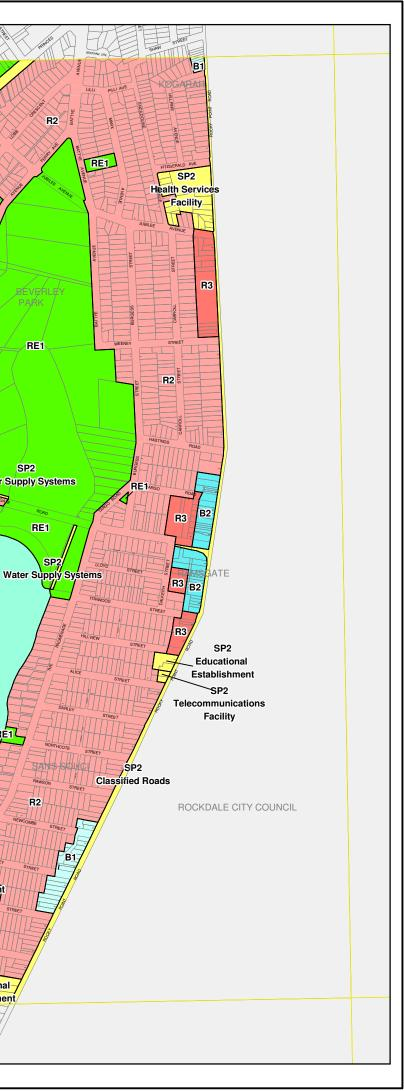














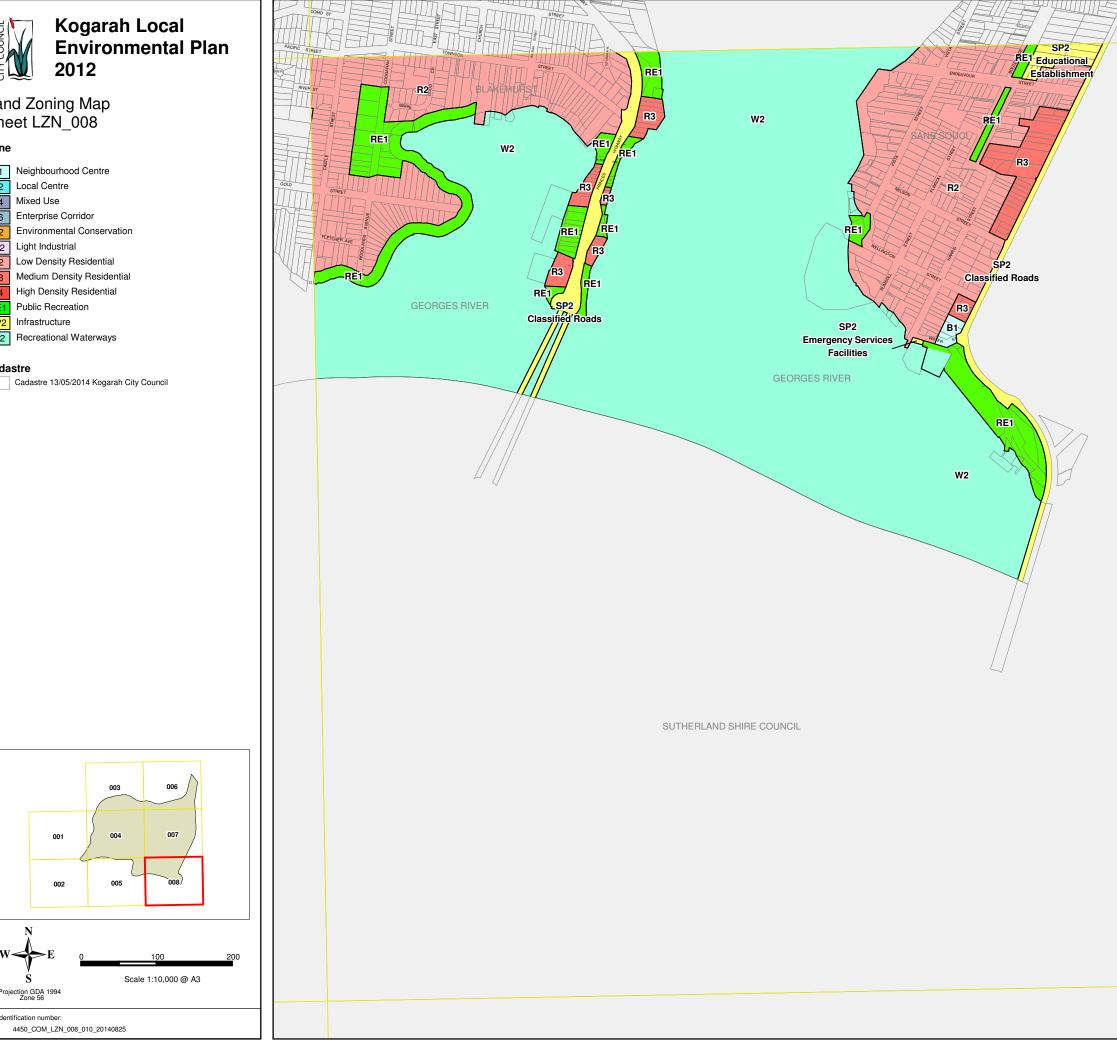
Kogarah Local Environmental Plan 2012

Land Zoning Map Sheet LZN_008



Cadastre

006 003 001 004 007 002 005 W Scale 1:10,000 @ A3 Projection GDA 1994 Zone 56 Map identification number: 4450_COM_LZN_008_010_20140825



ROCKDALE CITY COUNCIL